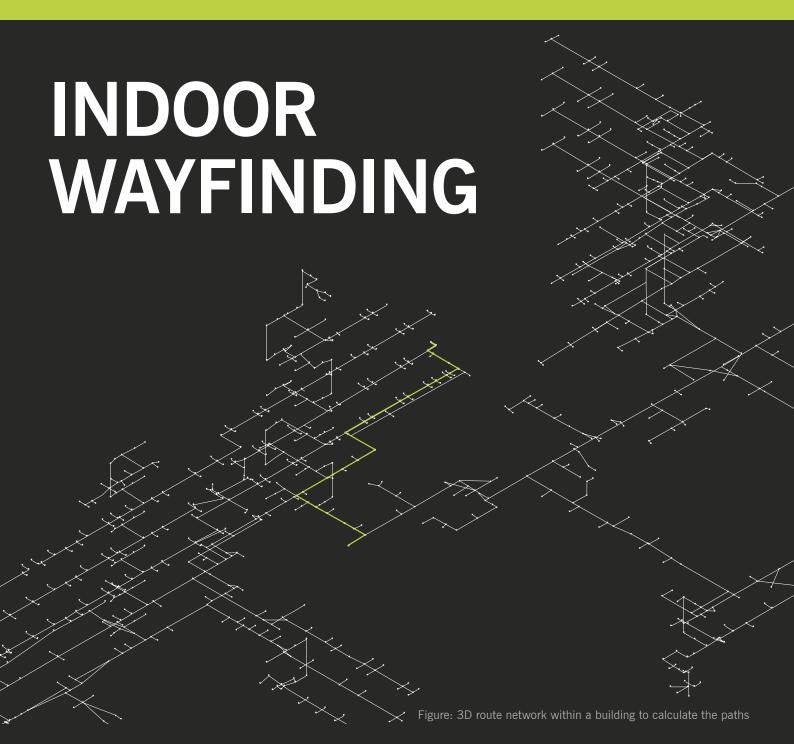




INTERACTIVE WAYFINDING SOLUTIONS







SOLUTIONS
Spectacular 3D and smart 2D wayfinding systems



DEVICESTurnkey applications for multiple devices or map module



REFERENCES

Indoor navigation in many industries worldwide in use



GUIDE^{3D}

Guide3D shows visitors of large buildings and areas the route in a spectacular, authentic and three-dimensional manner. Different views such as the first-person or bird's-eye view help the user to navigate.



3D OVERVIEW

Interactive 3D presentation of the surroundings and buildings



ANIMATED ROUTINGS

True to scale animated 3D routing from start to finish



INTELLIGENT ANIMATIONS

Movement and speed adapt to the surrounding situation



RECOGNITION EFFECT

The presentation according to the human perception supports the imparting of the route



MULTIPLE PERSPECTIVES

www.g3d.me/to/guide3d

Different views such as firstperson and bird's-eye view



INTELLIGENT PATH ALGORITHMS

Weightings, blocking segments as well as mono-directional routings



ALTERNATIVE ROUTING

Regular and accessible routings with indication of distance and duration to the meter



easyGuide is the lean indoor navigation system for a quick orientation for the visitors and employees. Floor plans with animated routes are displayed, supported by intelligent step-by-step technology.



MAP ENGINE WITH LOD

High performance interactive map engine with level of detail support



COMBINATION OF ROUTES

Navigation from any to any point of interest



STEP-BY-STEP NAVIGATION

Understandable and user-friendly step-by-step navigation



AUTOZOOM FUNCTION

Automatic adjustment of the viewport according to the path segment



A-B-C ROUTING

Routings with multiple intermediate stops



INTELLIGENT PATH ALGORITHMS

Weightings, blocking segments as well as mono-directional routings



ALTERNATIVE ROUTING

Regular and accessible routings with indication of distance and duration to the meter



WAYFINDING SOLUTIONS FOR MULTIPLE DEVICES

Only available from us! Test all applications live online:

Mobile simulation

www.easy-guide.mobi/simulator

PDF @

Share destinations and routes

www.g3d.me/to/linking

Print route description ...

www.g3d.me/to/print-portal

www.g3d.me/to/uke-print

www.g3d.me/to/uke-pdf



www.g3d.me/to/fu

www.g3d.me/to/2d-mall

www.g3d.me/to/kreisverwaltung

















Statistics

on usage and workload www.g3d.me/to/statistics



User interfaces

www.g3d.me/to/gui-en



Test on your smartphone

Test web applications for ...

- > www.g3d.me/to/oa-karlsruhe-web > www.g3d.me/to/hospital-web > www.g3d.me/to/mall-web

KEY FACTS

Everyone wants to benefit from all-encompassing solutions. For the following reasons, customers choose our wayfinding solutions:



MODULARITY

Create individual solutions by combining different products, add-ons and services



EASY INTEGRATION

Our online service can easily be integrated with all digital signage systems



INTUITIVE USER INTERFACES

Our applications are user-friendly and multilingual. Choose between individual and favorably template



DATA CONNECTION

Open interfaces and welldefined exchange formats for data connection



MULTIPLE CONTENT


Combine wayfinding, information and advertising



FULL SERVICE

We ensure a smooth operation and keep your application up to date

www.g3d.me/to/mapsengine-en



MAP MODULE FOR YOUR APPLICATIONS

The ,easyGuide maps engine is a generic, high-performance and intelligent map module with wayfinding function for easy integration into your applications: Native mobile apps, web apps and digital signage platforms.



SUCCESS STORIES www.g3d.me/to/references



UNIVERSITY

Start of the new semester and no orientation on the campus? Especially suitable for large campuses: the digital wayfinding system shows daily events up-to-date and guides from the starting point to the corresponding room..

"The digital wayfinding and information system serves as a daily updated course catalog, an interactive overview map as well as a stationary and mobile guidance system."

Dr. Christopher Wall, Head of EAS Freie Universtität Berlin



PARK PROPERTY

"Where did I park my car?" Center often provide numerous parking spaces. For the customer this is very convenient but it can also easily turn into something stressful. The car-finder navigates on the shortest way from the pay machine back to the car. Self-explanatory and without installation available on every mobile device:

www.g3d.me/to/carfinder-en

"Our visitors are very impressed and curious about the system."

Maria Stella Bertino, Center Management ADIGEO Center, Verona (IT)



Finding your way around a hospital can be challenging for patients, visitors and employees. In combination with invitations, the digital way-finding solutions show people exactly where they should meet. It reduces stress and uncertainty.

"Our patients and visitors made very positive experiences with the system. And that's what it's all about."

Marcus Fleischhauer, Management Board, Alice Hospital



HEADQUARTERS & ADMINISTRATION BUILDINGS

With the use of multiple media, visitors and employees are guided to their appointment in a highly convinient way. One of the main topics of our customers is to benefit from the digitisation by connecting existing databases such as personnel data and room management software.

"3d-berlin fulfilled all requests and requirements with expertise, so that the resulting wayfinding system exceed our expectations."

Harold Herbig, Lead Information Management Festo AG & CO. KG





RETAIL

The visitor wants to find offers quickly and to navigate on-site as well as by using his own smartphone. Our interactive information and wayfinding systems offer a high added value for the industry of shopping centers and department stores: intuitive interfaces; for kiosks and smartphones; very fast and easy rollout; combination of advertising space.

"The visitors are also highly interested in services regarding the arrival at the center: good signage, customer information and 3D routing system are sought-after."

Alexander Otto, Chairman of the ECE Management Board





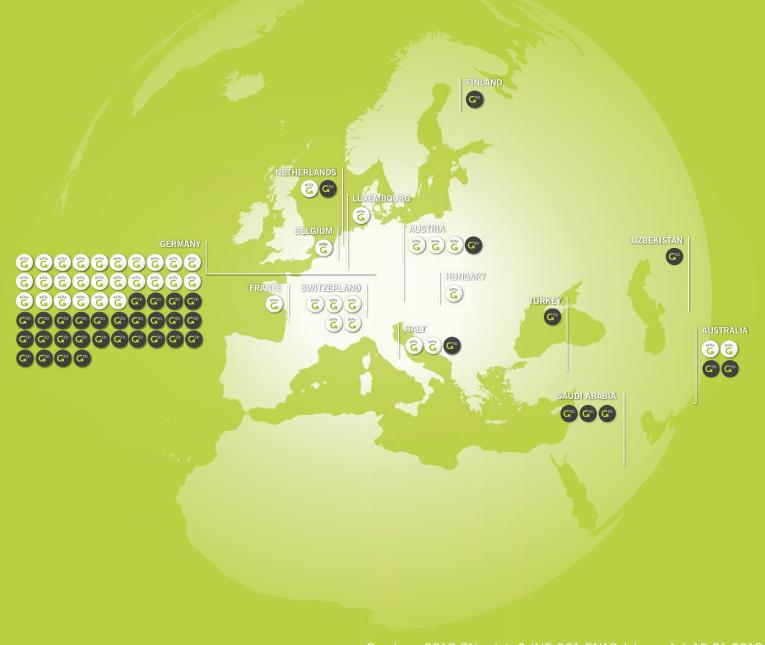








GLOBAL WAYFINDING SOLUTIONS



Brochure 2018 EN print: S-INF-001-EN18 | Issue A | 15.01.2018



ABOUT

3d-berlin vr solutions GmbH is specialized in interactive indoor wayfinding solutions and develops unique applications with the solutions 'Guide3D' (3D wayfinding) and 'easyGuide' (2D wayfinding) running on multiple devices: kiosk systems, mobile devices, browsers and as printout.

CONTACT US

3d-berlin vr solutions GmbH Geisbergstraße 16 10777 Berlin, Germany

+49 (0) 30-92 10 700-0 sales@3d-berlin.com

www.3d-berlin.com

LAUNCH YOUR PROJECT

- 1. Analysis of your requirement
- 2. Conception and outline of your user interface
- 3. Design and development with live previews
- 4. Rollout due date (only provide electricity and internet)
- 5. Full Service according to our SLA: www.g3d.me/to/sla